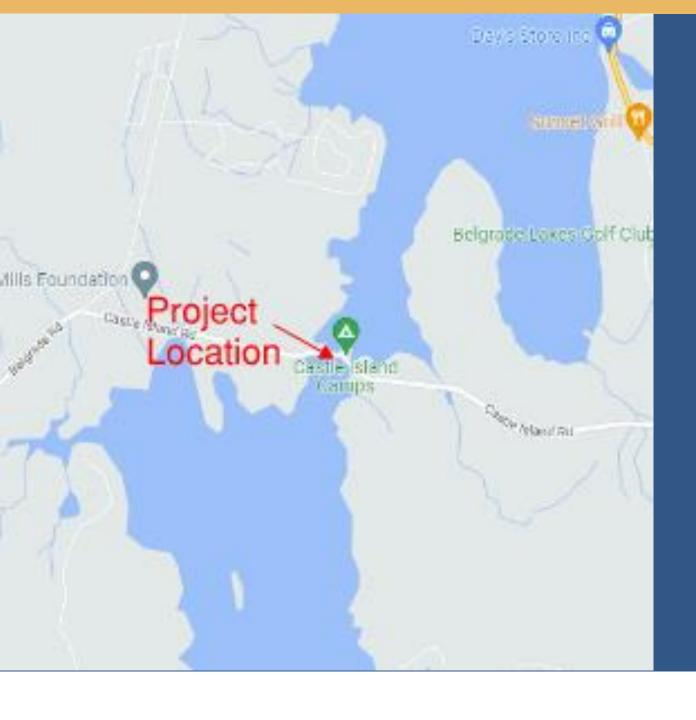


# ROME, NARROWS WEST BRIDGE NO 5912

Tony Beaulieu, P.E.






# PROJECT LOCATION

- •Castle Island Road
- •Approx 2.2 miles west of Route 27
- Spans over Long Pond

# EXISTING CONDITIONS

- Constructed in 1985
- •Two span steel bolted pipe arch culverts
- •Originally scheduled for replacement in 2024
- Recent sink hole, road closure and temporary structure
- Project will require detour, not enough room for temporary bridge or staged construction





# BRIDGE REPLACEMENT

- 56' Single Span Bridge
- 32" NEXT F Beam superstructure with concrete abutments
- 2 11 ft travel lanes with 1' shoulders
- Concrete curbing, railings and guardrail
- Maintaining existing hydraulic opening



# BRIDGE REPLACEMENT

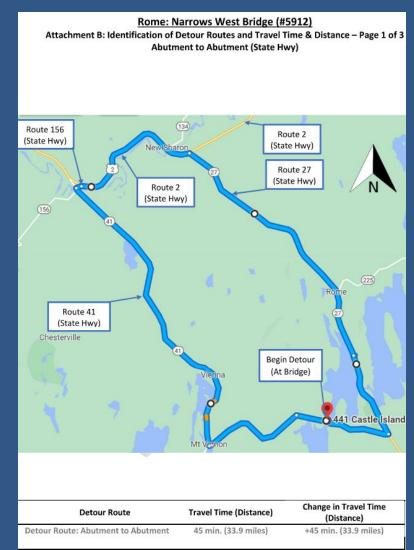
- Project to bid beginning of October
- In water work windowSeptember 10-April 30
- Anticipated completion before Memorial Day weekend





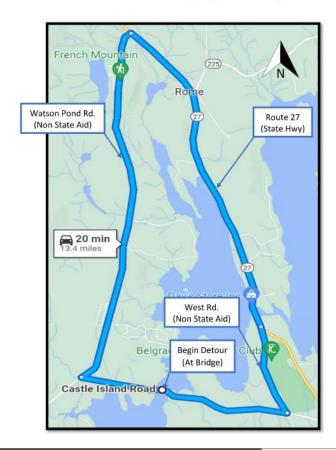
### MAINTENANCE OF TRAFFIC

- •Road closure- detour
- State Route- 34 miles, 45 minutes
- Local Route- 14 miles, 20 minutes



#### Rome: Narrows West Bridge (#5912)

Attachment B: Identification of Detour Routes and Travel Time & Distance – Page 2 of 3
Abutment to Abutment (Local/Non State Aid)



<b>Detour Route</b>	Travel Time (Distance)	Change in Travel Time (Distance)	
tour Route: Abutment to Abutment	20 min. (13.4 miles)	+20 min. (13.4 miles)	_



# MAINTENANCE OF TRAFFIC

- •Winter Maintenance
- •School buses
- Castle Island camps

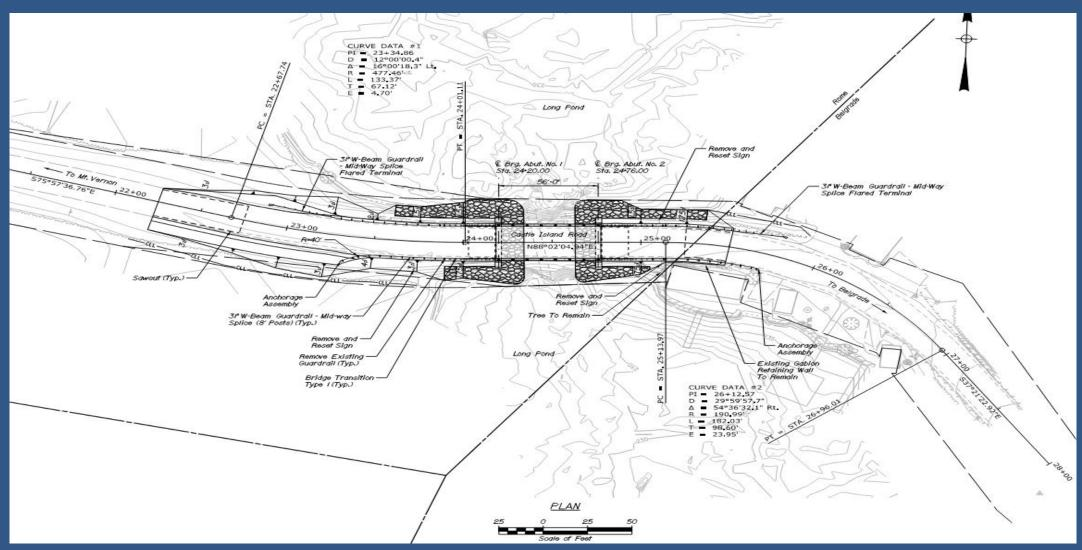


# NEXT STEPS/SCHEDULE

- •Final Design- 98% plans to be developed for bid
- Advertise October 2022
- •Construction November 2022-May 2023

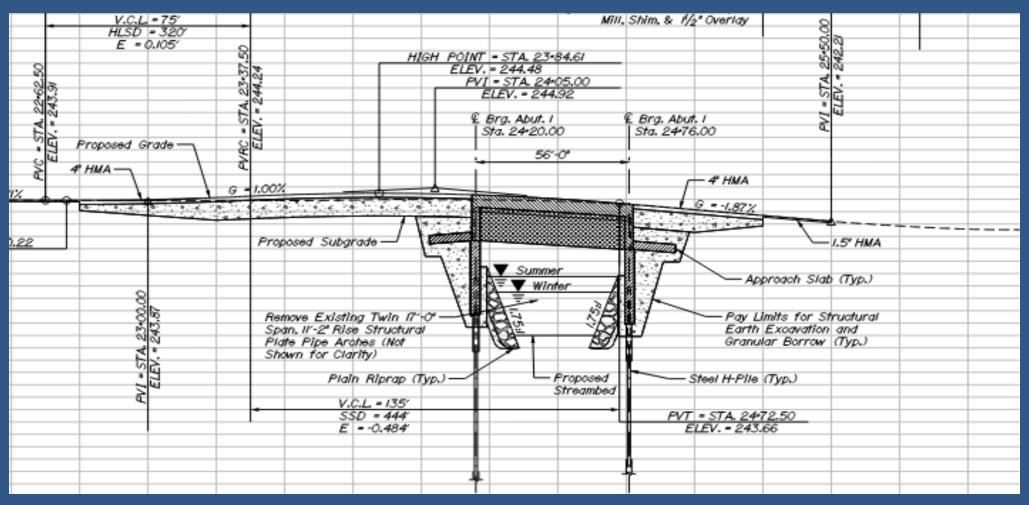


# PRELIMINARY PLANS- PLAN VIEW





### PRELIMINARY PLANS- PROFILE





# PRELIMINARY PLANS- TYPICAL SECTIONS

